

Photo 10



Photo 11



Photo 13

Photo 14





Photo 16

Photo 17




Photo 12





Photo 15

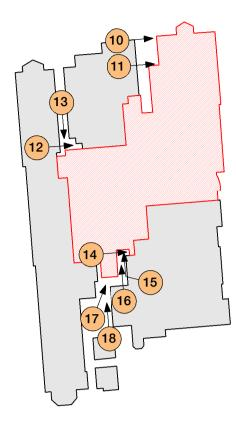
The use of this data by the recipient acts as an agreement of the following statements. Do not use this data if you do not agree with any of the following statements:-

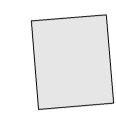
All drawings are based upon site information supplied by third parties and as such their accuracy cannot be guaranteed. All features are approximate and subject to clarification by a detailed topographical survey, statutory service enquiries and confirmation of the legal boundaries.

The controlled version of this drawing should be viewed in DWF or PDF format not DWG or other formats. All prints of this drawing must be made in full colour. Where this drawing has been based upon Ordnance Survey data, it has been reproduced under the terms of Ryder Licence No. 100000144. Reproduction of this drawing in whole or in part is prohibited without the prior permission of Ordnance Survey. Do not scale the drawing. Use figured dimensions in all cases. Check all dimensions on site. Report any discrepancies in writing to Ryder before proceeding.



Existing Building - Retained Existing Building - Demolished







P2	Issued for Planning	RBEM	GSE	10/09/21
Rev.	Description	Drawn	Checked	Date
Amenc	Iment			
Suitab	ility			
Work	in Progress			
Projec	t			
Gallifo	ord Try			
Gree	nhead College			
Hudc	lersfield			
Drawir	ng			
Existi	ng Building Elevations (Pho	otographic)	02	
Drewin	-			
Drawir	1g No.			

Drawing No.						
Project ID	Originator	Zone	Level	Туре	Role	Number
NE8659	- RYD -	- 00	ZZ -	DR -	А	- 0411
Ryder Project N	lo. So	ale at A1		Status		Revision
10487-00	1	: 1250		S0		P2



Photo 18