

Kirklees Council

Heckmondwike Blueprint

Community Feedback Report

Reference: 02

Issue | 11 September 2023





This report takes into account the particular instructions and requirements of our client. It is not intended for and should not be relied upon by any third party and no responsibility is undertaken to any third party.

Job number 285869-00

Ove Arup & Partners Limited Admiral House Rose Wharf 78 East Street Leeds LS9 8EE United Kingdom arup.com



Document Verification

Project title Three Local Centres

Document title Heckmondwike Community Feedback Report

Job number

285869-04

Document ref

File reference 02

Revision	Date	Filename	Heckmondwike	Community Feed	dback Report V1
First Draft - For Issue	-27/07/2023	Description	First Draft		
			Prepared by	Checked by	Approved by
		Name	Dana Abara / Hannah Brown	Ryan Gooney	Phil White
		Signature	Trainian Brown		
Second 11/09/2023		Filename	Heckmondwike Community Feedback Report V2		
Draft – For Issue		Description	Second Draft following Kirklees Council comments		
			Prepared by	Checked by	Approved by
		Name			
		Signature			
		Filename			
		Description			
			Prepared by	Checked by	Approved by
		Name			
		Signature			

Issue Document Verification with Document

Contents

1.	Introduction	1	
1.1	Purpose of this report	1	
2.	Approach to consultation	2	
2.1	Approach	2	
2.2	Publicity	2	
2.3	Consultation activities	3	
3.	Feedback Analysis	4	
3.1	Types of feedback	4	
3.2	Questionnaire analysis	4	
4.	Discussion of consultation responses and next steps	27	
4.1	Discussion	27	
4.2	Next steps	29	
5.	Conclusion	31	
Table	es		
	e 1: Awareness Raising Activities	2	
Table	e 2: Consultation Events	3	
Table	e 3: Visitor stats from Virtual Engage	3	
Table	e 4: Distribution of Respondents by Feedback Method	4	
Table	e 5: Key themes and the corresponding details and frequency from Question 11	24	
Figu	res		
	re 1: Responses to Question 1	5	
•	re 2: Responses to Question 2	6	
•	re 3: Responses to Question 3	6	
•	re 4: Responses to Question 4a	7	
_	re 5: Responses to Question 4b	7	
_	re 6: Responses to Question 4c	8	
•	re 7: Responses to Question 5a	9	
_	re 8: Responses to Question 5b	10	
_	re 9: Responses to Question 5c	10	
Figur	re 10: Responses to Question 5d	11	
Figur	re 11: Responses to Question 6a	11	
Figur	re 12: Responses to Question 6b	12	
_	re 13: Responses to Question 6c	12	
•	re 14: Responses to Question 6d	13	
_	re 15: Responses to Question 7a	13	
_	re 16: Responses to Question 7b	14	
_	Figure 17: Responses to Question 7c		

Figure 18: Responses to Question 7d	15
Figure 19: Responses to Question 8a	15
Figure 20: Responses to Question 8b	16
Figure 21: Responses to Question 8c	16
Figure 22: Responses to Question 8d	17
Figure 23: Responses to Question 9a	17
Figure 24: Responses to Question 9b	18
Figure 25: Responses to Question 9c	18
Figure 26: Responses to Question 9d	19
Figure 27: Responses to Question 10a	19
Figure 28: Responses to Question 10b	20
Figure 29: Responses to Question 10c	20
Figure 30: Responses to Question 10d	21
Figure 31: Responses to Question 10e	22
Figure 32: Summary of Project Prioritisation - projects ranked as highest priority ('1')	22
Figure 33: Summary of Project Prioritisation - projects ranked as lowest priority ('5')	23
Figure 34: Key Themes from Question 11	24
Figure 35: What is your age group?	27
Figure 36: Heckmondwike Town Centre Consultation Letter to Businesses	32
Figure 37: Heckmondwike Town Centre Consultation Letter to Residents	33
Figure 38: Screenshot of Virtual Engage	34
Figure 39: Consultation Boards	35

Drawings

No table of figures entries found.

Pictures

No table of figures entries found.

Photographs

No table of figures entries found.

Attachments

No table of figures entries found.

Appendices

Appendix A: Publicity	32
Appendix B: Consultation Materials	34

1. Introduction

Arup has been commissioned by Kirklees Council to develop masterplans in the Kirklees District for Batley, Cleckheaton and Heckmondwike. This report covers the feedback received from the Heckmondwike public consultation on the Heckmondwike Blueprint which was live from 19 May 2023 to 19 June 2023.

The Heckmondwike Blueprint is being developed to guide investment in the town centre over a ten-to-fifteen-year period. It aims to identify areas where growth and revitalisation can occur, to support investment in the town. Kirklees Council, led by ward councillors, is working in partnership with local communities, businesses, developers and voluntary groups to encourage investment in the town centre.

Prior to this public consultation, the local community have been involved in providing feedback on their local area and identifying opportunities for improvements through the Kirklees Place Standard exercise. The emerging concept masterplan proposals and subsequent public consultation have built on the outcomes from the Place Standards process.

The aim of the Blueprint public consultation was to encourage the local community to take part and provide feedback to help prioritise the masterplan ideas and projects, which will influence the design development and delivery strategy. Engagement and consultation have worked hard to be transparent, inclusive and comprehensive.

1.1 Purpose of this report

The purpose of this document is to report on the public consultation carried out for Heckmondwike Blueprint. The report is set out as follows:

- Section 2 sets out the approach to consultation;
- Section 3 presents the analysis of feedback received and response to key themes raised regarding the design of the masterplan;
- Section 4 provides a conclusion to this report; and
- Appendices A and B include publicity and consultation materials.

2. Approach to consultation

2.1 Approach

This section sets out the approach to consulting with the local community about the proposed masterplan for Heckmondwike. The aim of the consultation was to raise awareness of the proposals among the local community, gather feedback from the public and stakeholders about the proposed masterplan and help to prioritise the proposed projects.

The approach to consultation has included a range of traditional and digital methods of engagement to help everybody access the information and provide their views. Traditional methods of engagement included sending notification letters to the local community, putting up posters in local facilities and hosting in-person consultation events for people to talk to the project team. Digital methods of engagement included hosting an online webpage using the Arup Virtual Engage platform where people could interact with consultation boards and find out more information.

The consultation period ran for 4 weeks to allow time for people to access information and to receive any hard copies of materials and questionnaires if requested.

2.2 Publicity

Table 1 provides information about the awareness-raising activities Kirklees Council undertook prior to the public consultation.

Table 1: Awareness Raising Activities

Communication Channel	Who	Summary
Notification letters	All households within Heckmondwike's wards.	Letters sent prior to the consultation starting to raise awareness of the upcoming consultation events and online Virtual Engage website and provide the opportunity to request a paper copy (example in Appendix A).
Posters and flyers	Public	Posted in shops and community facilities e.g., local shops prior to the consultation starting to raise awareness of upcoming consultation events.
Library	Public	Information was available in the library throughout the consultation period.
Media	Public	Social media posts via Kirklees Council Facebook, next door, Kirklees Together and Twitter pre-public consultation.
		Press releases pre-public consultation.
		Social media targeted polls on the consultation questions.
Project webpage	Public and stakeholders	A dedicated project page on Kirklees Council website to inform the public about the upcoming consultation events and provide a link to Virtual Engage.
Business Drop in	Businesses	Dropped into all businesses within the town centre to answer their questions on the proposals.
Business Masterplan Pack	Businesses	A pack including a covering letter (example in Appendix A), paper copy of the masterplan, questionnaire and free post envelope was sent to all businesses within 250m of the town centre boundary.

2.3 Consultation activities

The public consultation was live from 19 May 2023 to 19 June 2023.

2.3.1 Public consultation events

The Council held four in-person public consultation events to provide an opportunity for the public to speak with members of the project team about the Blueprint and ask any questions. The events were held on different days, times of the day to reach a wide audience. Physical consultation boards were on display throughout the consultation period at Heckmondwike Farmer's Market, The Pavilion, Firth Park and Brighton Street Community Centre. Hard copies of the questionnaire were available for the public to submit their feedback upon request.

Table 2: Consultation Events

Date	Time	Location	Approximate number of visitors
20 May 2023	8am – 12pm	Heckmondwike Farmer's Market	35
25 May 2023	12pm – 2pm	The Pavilion	25
08 June 2023	2pm – 4pm	Brighton Street Community Centre	15
13 June 2023	6pm – 8pm	The Pavilion	6

2.3.2 Virtual Engage

In addition to the in-person consultation events, Arup hosted an online website (Virtual Engage) where the public could interact with the consultation materials and submit their feedback by answering the online questionnaire. Figure 38 shows an example of the Virtual Engage webpage.

Table 3: Visitor stats from Virtual Engage

Date range	Total Page Views	Total Users	Source (Top 3)
19 May – 19 June 2023	925	148	Kirklees.gov.uk Direct to the Virtual Engage website Statics.teams.cdn.office.net

2.3.3 Consultation materials

Consultation materials sought to provide the public with insight into the proposals to enable them to provide their feedback and to facilitate discussions between the public and the project team. The following materials were provided online and made available in paper copy as requested:

- Virtual Engage consultation boards;
- Physical consultation boards on display at Heckmondwike Farmer's Market, The Pavilion, Firth Park and Brighton Street Community Centre; and
- Questionnaire (hard copies available at the consultation events and online on Virtual Engage).

The consultation boards provided information about the proposed masterplan which included: Heckmondwike baselining, spatial analysis, masterplan principles, phasing and projects, feedback and next steps.

3. Feedback Analysis

During the consultation period (19 May 2023 to 19 June 2023), a total of 234 responses were received through various channels, including virtual engagement, email, social media, and paper copies. The distribution of respondents is presented in Table 4 below.

Table 4: Distribution of Respondents by Feedback Method

Feedback Channel	Number of Respondents
Virtual Engage	148
Social Media	47
Paper Copy	38
Email	1

The following section provides analysis of the responses and a response to key consultation themes.

3.1 Types of feedback

Feedback was received through the following channels:

- Virtual Engage questionnaire responses submitted online via Virtual Engage website.
- Our Local Centres inbox responses submitted via email.
- Paper copy responses responses submitted via post.

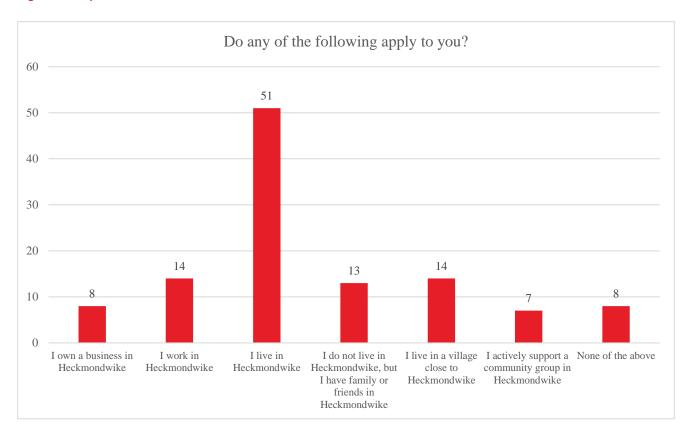
3.2 Questionnaire analysis

There were 11 questions in total, which included 10 closed questions and 1 open question. There was also a question regarding the respondents' age group to gather demographic information.

Question 1: Do any of the following apply to you?

97 respondents answered Question 1. Respondents could select as many options as relevant to them. The most frequent responses were 'I live in Heckmondwike' (53%), 'I live in a village close to Heckmondwike' (14%) and 'I do not live in Heckmondwike, but I have family or friends in Heckmondwike' (13%), as shown in Figure 1. This indicates that a significant portion of the respondents have experiences in Heckmondwike either by residing in the area or through family/ friends.

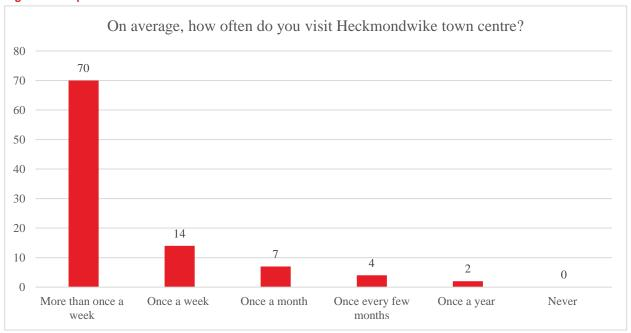
Figure 1: Responses to Question 1



Question 2: On average, how often do you visit Heckmondwike town centre?

98 respondents answered Question 2. Respondents were asked about how often they visit Heckmondwike town centre on average. The majority of respondents, approximately 71%, reported visiting Heckmondwike town centre more than once a week. Additionally, 14% of the respondents stated they visit the town centre once a week, as shown in Figure 2.

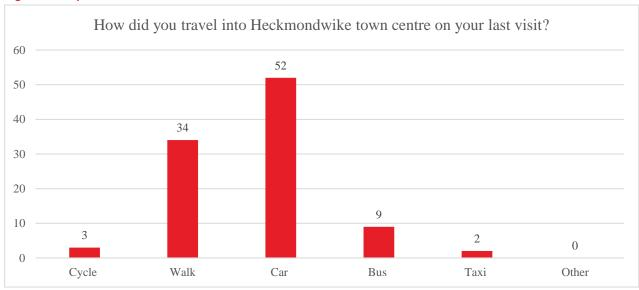
Figure 2: Responses to Question 2



Question 3: How did you travel into Heckmondwike town centre on your last visit?

98 respondents answered Question 3 regarding how they travelled into Heckmondwike town centre on their last visit. Approximately 53% of the respondents used a car as their mode of transportation, highlighting the reliance on cars to travel into the town centre. However, it is encouraging to note that 35% of the respondents chose to walk into the town centre on their last visit. Approximately 9% of respondents travelled by bus, whist those using taxis and bicycles was limited to a few respondents, as shown in Figure 3.

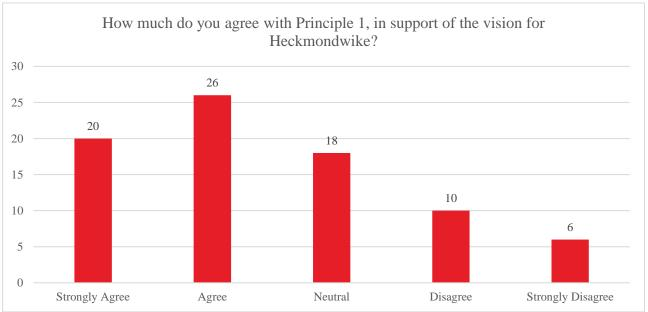
Figure 3: Responses to Question 3



Question 4a: The town has a strong sense of place by providing and celebrating cultural assets through community events, markets and community facilities, which are engaging for all ages. Principle 1 aims to celebrate community and inclusivity. How much do you agree with Principle 1 in support of the vision for Heckmondwike?

80 respondents answered Question 4a regarding their agreement with Principle 1, which focuses on fostering community cohesion and inclusivity. The results indicate a generally positive sentiment towards the principle as approximately 58% selected 'Strongly Agree' or 'Agree'. Around 23% of the respondents were neutral, while 20% selected 'Disagree' or 'Strongly Disagree' – as shown in Figure 4.

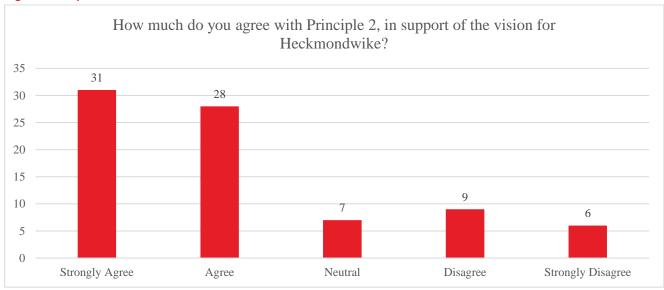
Figure 4: Responses to Question 4a



Question 4b: Improved connectivity and legibility throughout the town would support safe and attractive pedestrian and cycling routes. Principle 2 focuses on providing a vibrant and active town with strong connectivity for all users. How much do you agree with Principle 2 in support of the vision for Heckmondwike?

81 responses answered Question 4b, which aimed to assess the respondents' agreement with Principle 2 in support of the vision for Heckmondwike. This principle focuses on providing a vibrant and active town with strong connectivity for all users. More than half of the respondents are in agreement with Principle 2 as approximately 38% selected 'Strongly Agree' and 35% selected 'Agree'. Approximately 9% had a neutral stance to this principle, while 19% opted for 'Disagree' or 'Strongly Disagree', as displayed in Figure 5.

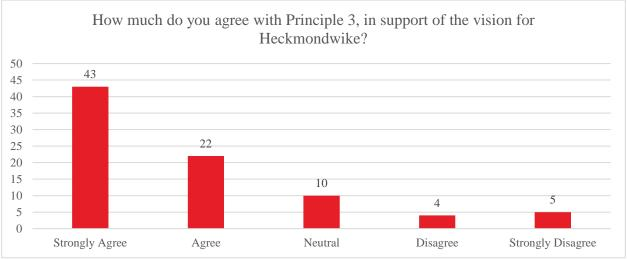
Figure 5: Responses to Question 4b



Question 4c: Enhanced natural assets and the creation of new green spaces and pocket parks can help support the wellbeing and health of residents and sustainability of the town. Principle 3 looks to promote a sustainable and healthy town with good access to parks and green spaces. How much do you agree with Principle 3 in support of the vision for Heckmondwike?

84 respondents answered Question 4c regarding their agreement of Principle 3, which focuses on promoting a sustainable and healthy town with good access to green spaces. As displayed in Figure 6, 36 respondents (approximately 77%) either 'Strongly Agree' or 'Agree' with Principle 3 in support of the vision for Heckmondwike. Approximately 12% were neutral and 11% selected 'Disagree'/ 'Strongly Disagree'.





A set of projects have been identified and proposed to enhance Heckmondwike town centre and align with the vision and objectives of the blueprint. These projects include:

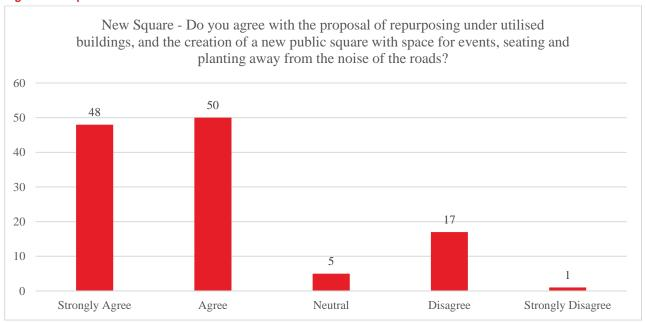
- New Square;
- A connected Green Park;
- Reworked Market Square;
- Algernon Firth Park;
- Greenway Link; and
- Bus Station.

New Square

Question 5a: Do you agree with the proposals in New Square to repurpose underutilised buildings and create a new public square with space for events, seating and planting away from the noise of the roads?

121 respondents answered Question 5a. Approximately 81% (98 respondents) selected 'Strongly Agree' or 'Agree' regarding the proposals to repurpose underutilised buildings and create a new public square in New Square, as shown in Figure 7.

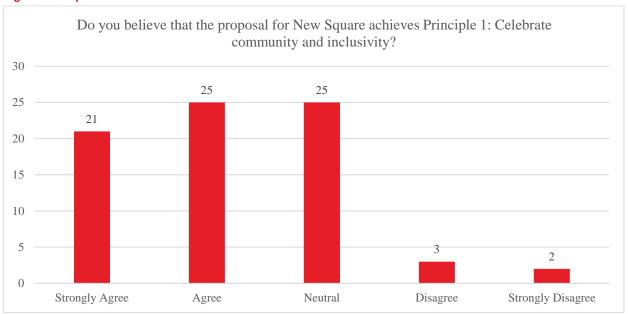
Figure 7: Responses to Question 5a



Question 5b: Do you believe that the proposal for New Square achieves 'Principle 1: Celebrate Community and Inclusivity'?

76 respondents answered Question 5b. 46 respondents (61%) are in agreement that the proposals put forth for New Square align with Principle 1 to celebrate community and inclusivity. 25 respondents (approximately 33%) held a neutral stance, shown in Figure 8.

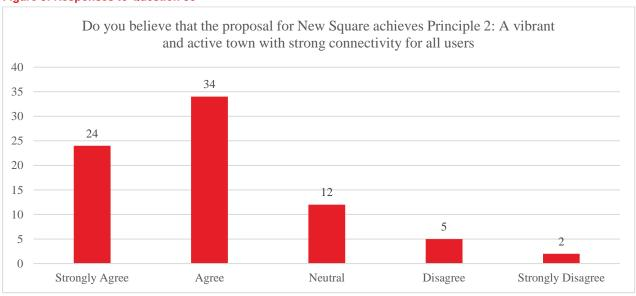
Figure 8: Responses to Question 5b



Question 5c: Do you believe that the proposal for New Square achieve 'Principle 2: A Vibrant and Active Town with Strong Connectivity for All Users'?

77 respondents answered Question 5c. 58 respondents (approximately 75%) indicated their agreement that the proposals for New Square align with Principle 2. On the other hand, 12 respondents remained neutral, while 7 respondents were in disagreement, as shown in Figure 9.

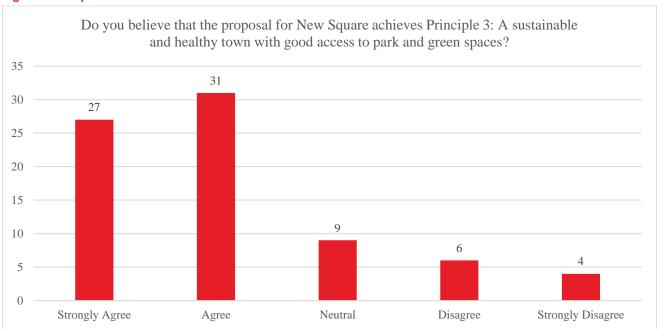
Figure 9: Responses to Question 5c



Question 5d: Do you believe that the proposal for New Square achieve 'Principle 3: A Sustainable and Healthy Town with Good Access to Parks and Green Spaces'?

77 respondents answered Question 5d. Over 70% of the respondents are in agreement that the proposals for New Square achieve Principle 3, shown in Figure 10.

Figure 10: Responses to Question 5d

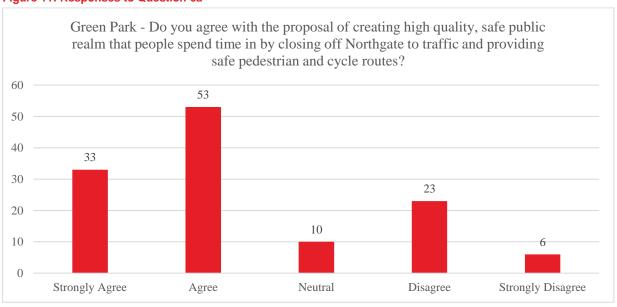


Green Park

Question 6a: Do you agree with the proposal in Green Park of creating high quality, safe public realm that people spend time in by closing off Northgate to traffic and providing safe pedestrian and cycle routes?

125 respondents answered Question 6a. Over 65% of the respondents agree with the proposals of creating high quality, safe public realm and providing safe pedestrian and cycle routes, as displayed in Figure 11.

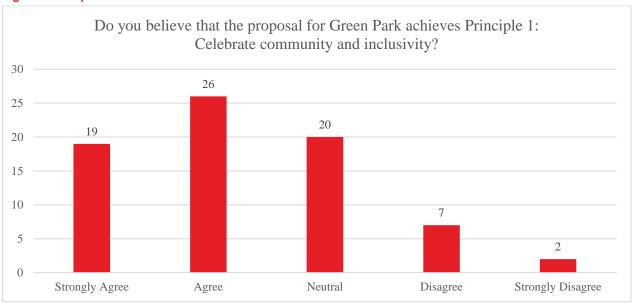
Figure 11: Responses to Question 6a



Question 6b: Do you believe that the proposal for the Green Park achieve 'Principle 1: Celebrate Community and Inclusivity'?

74 respondents answered Question 6b. Most respondents (61%) agreed that the proposals for Green Park achieve Principle 1, whereas 20 respondents (27%) provided a neutral response, as shown in Figure 12.

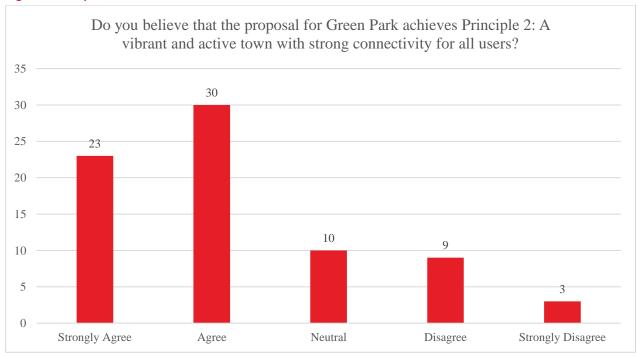
Figure 12: Responses to Question 6b



Question 6c: Do you believe that the proposal for the Green Park achieves 'Principle 2: A Vibrant and Active Town with Strong Connectivity for All Users'?

75 respondents answered Question 6c. The majority of respondents (71%) selected either 'Strongly Agree' or 'Agree', indicating that they believe the proposals for the Green Park achieve Principle 2. 10 respondents provided a neutral response and 12 were in disagreement, as shown in Figure 13.

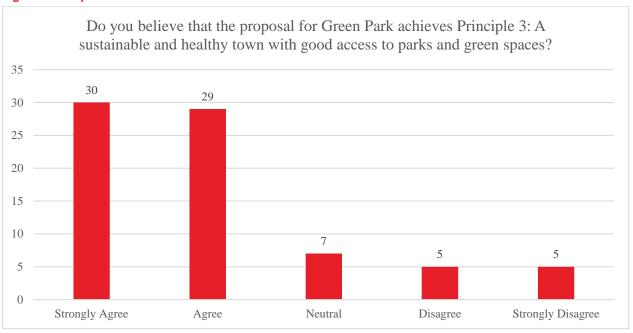
Figure 13: Responses to Question 6c



Question 6d: Do you believe that the proposal for the Green Park achieves 'Principle 3: A Sustainable and Healthy Town with Good Access to Parks and Green Spaces'?

76 respondents answered Question 6d. Over 75% are in agreement that the proposals for Green Park achieve Principle 3, as shown in Figure 14.

Figure 14: Responses to Question 6d

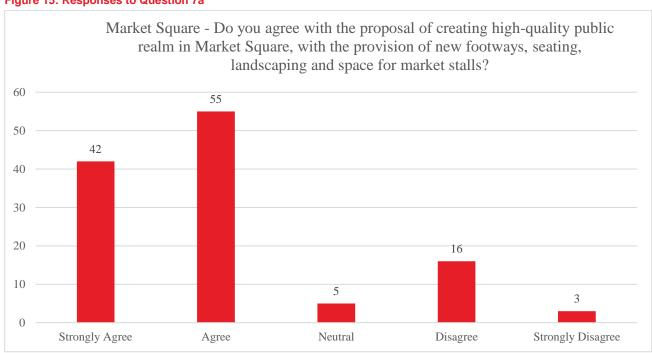


Market Square

Question 7a: Do you agree with the proposal of creating high-quality public realm in Market Square, with the provision of new footways, seating, landscaping and space for market stalls?

121 respondents answered Question 7a. Approximately 80% agree with the proposals of creating high-quality public realm in Market Square, as displayed in Figure 15.

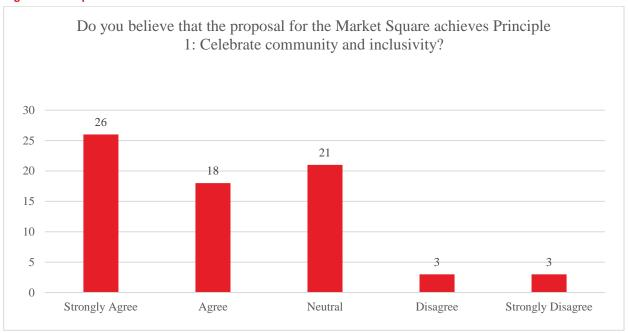
Figure 15: Responses to Question 7a



Question 7b: Do you believe that the proposal for the Market Square achieves 'Principle 1: Celebrate Community and Inclusivity'?

71 respondents answered Question 7b. 44 respondents (approximately 62%) believe that the proposals for the Market Square achieves Principle 1, whereas 21 respondents (30%) were neutral, shown in Figure 16.

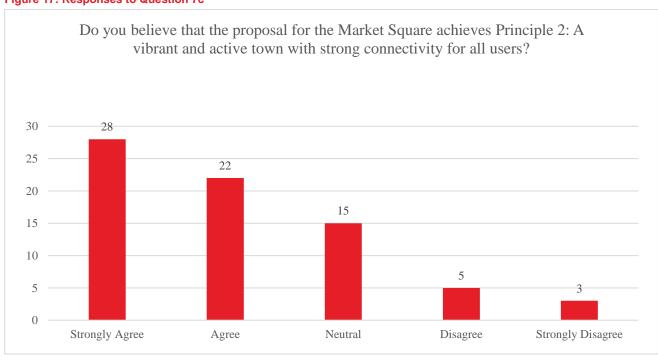
Figure 16: Responses to Question 7b



Question 7c: Do you believe that the proposal for the Market Square achieves 'Principle 2: A Vibrant and Active Town with Strong Connectivity for All Users'?

73 respondents answered Question 7c. Most respondents (68%) were in agreement that the proposal for the Market Square achieves Principle 2 and approximately 21% were neutral, shown in Figure 17.

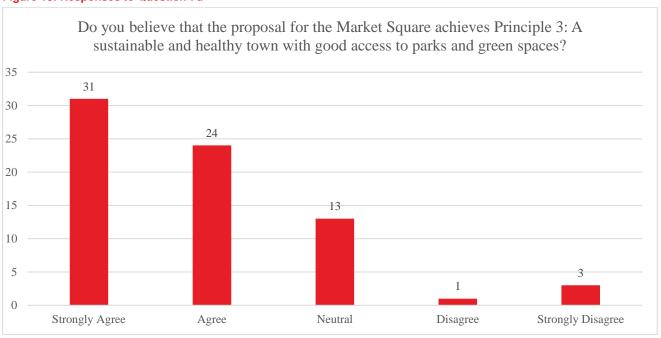
Figure 17: Responses to Question 7c



Question 7d: Do you believe that the proposal for the Green Park achieves 'Principle 3: A Sustainable and Healthy Town with Good Access to Parks and Green Spaces'?

72 respondents answered Question 7d. Over 75% of the respondents are in agreement that the proposal for the Market Square achieves Principle 3 and approximately 18% are neutral, shown in Figure 18.

Figure 18: Responses to Question 7d

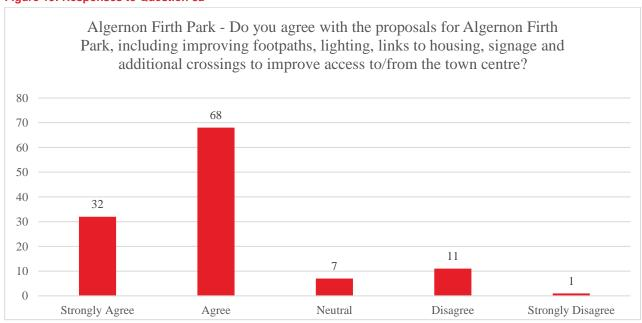


Algernon Firth Park

Question 8a: Do you agree with the proposals for Algernon Firth Park, including improving footpaths, lighting, links to housing, signage and additional crossings to improve access to/from the town centre?

119 respondents answered Question 8a. The most frequent responses were 'Strongly Agree' and 'Agree', with over 80% of the respondents being in agreement with the proposals for Algernon Firth Park, as shown in Figure 19.

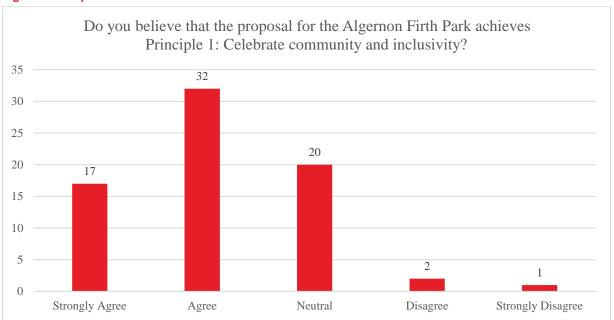
Figure 19: Responses to Question 8a



Question 8b: Do you believe that the proposal for Algernon Firth Park achieves 'Principle 1: Celebrate Community and Inclusivity'?

72 respondents answered Question 8b. Over 65% of the respondents agreed that the proposals for Algernon Firth Park achieve Principle 1 and over 25% are neutral, as shown in Figure 20.

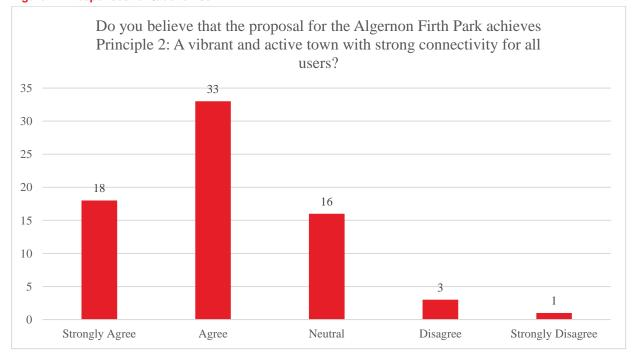
Figure 20: Responses to Question 8b



Question 8c: Do you believe that the proposal for Algernon Firth Park achieves 'Principle 2: A Vibrant and Active Town with Strong Connectivity for All Users'?

71 respondents answered Question 8c. Most respondents (approximately 72%) are in agreement that the proposal for Algernon Firth Park achieves Principle 2 and approximately 23% had a neutral stance, as shown in Figure 21.

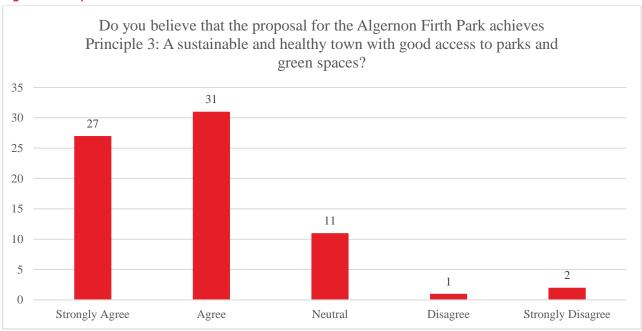
Figure 21: Responses to Question 8c



Question 8d: Do you believe that the proposal for Algernon Firth Park achieves 'Principle 3: A Sustainable and Healthy Town with Good Access to Parks and Green Spaces'?

72 respondents answered Question 8d. The majority of respondents, approximately 81%, agreed that the proposal for Algernon Firth Park achieve Principle 3 and 15% were neutral, as shown in Figure 22.

Figure 22: Responses to Question 8d

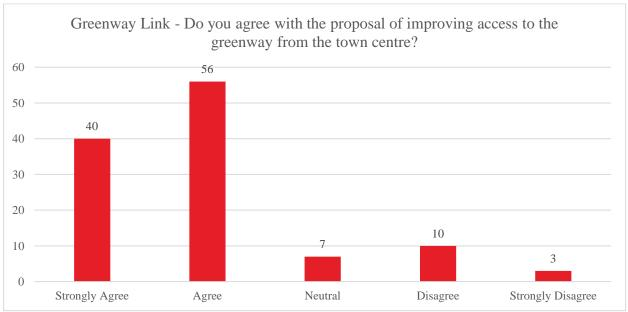


Greenway Link

Question 9a: Do you agree with the proposal at Greenway Link of improving access to the greenway from the town centre?

116 respondents answered Question 9a. Over 80% of the respondents agree with the proposal at Greenway Link of improving access to the Greenway from the town centre, as shown in Figure 23.

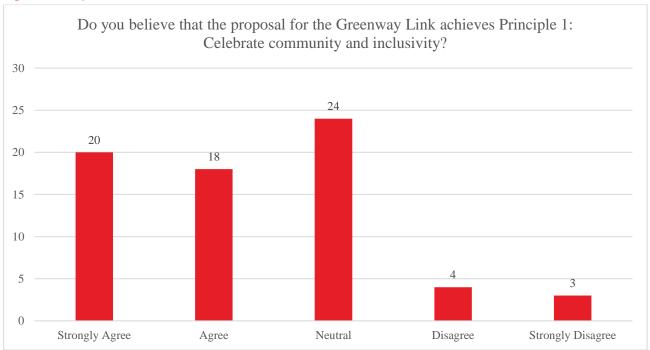
Figure 23: Responses to Question 9a



Question 9b: Do you believe that the proposal for the Greenway Link achieves 'Principle 1: Celebrate Community and Inclusivity'?

69 respondents answered Question 9b. Approximately 55% of the respondents agreed that the proposal for the Greenway Link achieves Principle 1, whereas 35% were neutral, as shown in Figure 24.

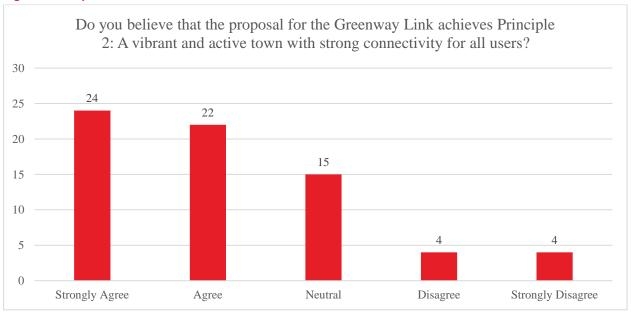
Figure 24: Responses to Question 9b



Question 9c: Do you believe that the proposal for the Greenway Link achieves 'Principle 2: A Vibrant and Active Town with Strong Connectivity for All Users'?

69 respondents answered Question 9c. Over 65% of the respondents agreed that the proposal for the Greenway Link achieves Principle 2 and approximately 22% were neutral, as shown in Figure 25.

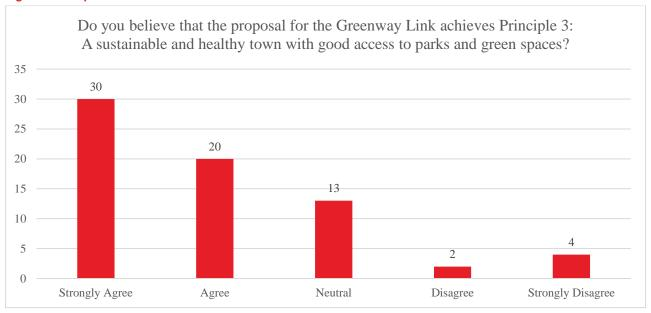
Figure 25: Responses to Question 9c



Question 9d: Do you believe that the proposal for the Greenway Link achieves 'Principle 3: A Sustainable and Healthy Town with Good Access to Parks and Green Spaces'?

69 respondents answered Question 9d. Over 70% agree that the proposal for the Greenway Link achieves Principle 3 and approximately 19% were neutral, as shown in Figure 26.

Figure 26: Responses to Question 9d



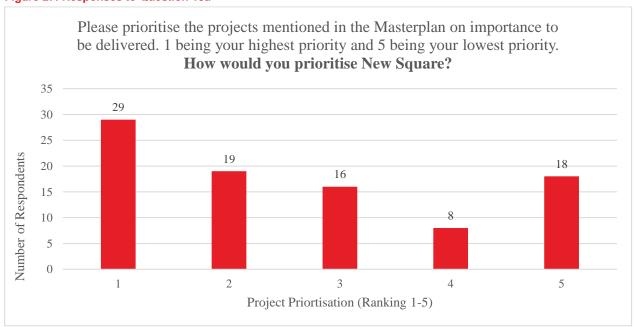
Question 10: Please prioritise the projects mentioned in the Masterplan on importance to be delivered. 1 being your highest priority and 5 being your lowest priority.

Question 10a: How would you prioritise New Square?

90 respondents answered Question 10a. 53% of the respondents rated New Square as being the highest priority, 18% rated it as mid priority and 29% rated it as lowest priority*, as shown in Figure 27.

*1-2 being highest priority, 3 being mid-priority and 4-5 being lowest priority.

Figure 27: Responses to Question 10a

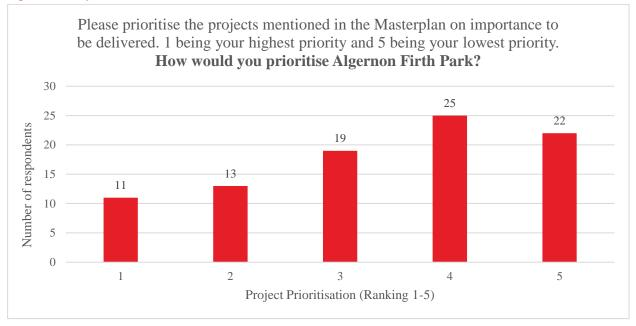


Question 10b: How would you prioritise Algernon Firth Park?

90 respondents answered Question 10b. 27% considered the proposals at Algernon Firth Park to be of highest priority, while 21% rated it as mid-priority. In contrast, 52% rated it as the lowest priority, as shown in Figure 28.

*1-2 being highest priority, 3 being mid-priority and 4-5 being lowest priority.

Figure 28: Responses to Question 10b

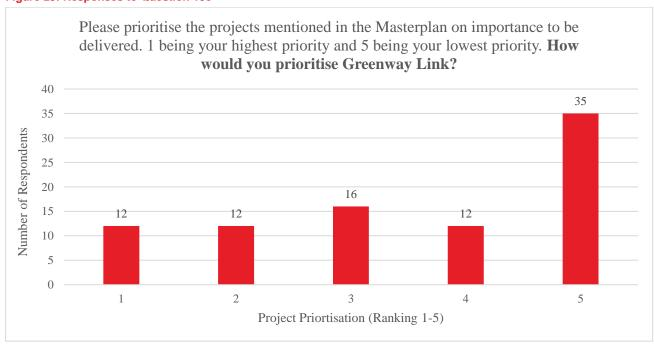


Question 10c: How would you prioritise Greenway Link?

87 respondents answered Question 10c. 28% prioritise the proposals at Greenway Link as the highest priority, 18% rated as mid-priority and 54% rated it as being the lowest priority*, as shown in Figure 29.

*1-2 being highest priority, 3 being mid-priority and 4-5 being lowest priority.

Figure 29: Responses to Question 10c

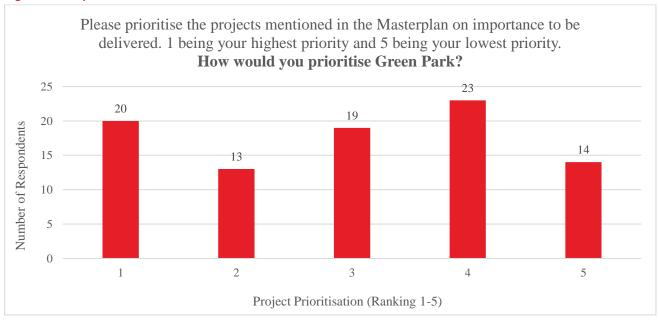


Question 10d: How would you prioritise Green Park?

89 respondents answered Question 10d. There was a fairly even distribution of responses, with 37% rating the proposals at Green Park as highest priority, 21% rating it as mid-priority and 42% rating it as lowest priority*, as shown in Figure 30.

*1-2 being highest priority, 3 being mid-priority and 4-5 being lowest priority.

Figure 30: Responses to Question 10d

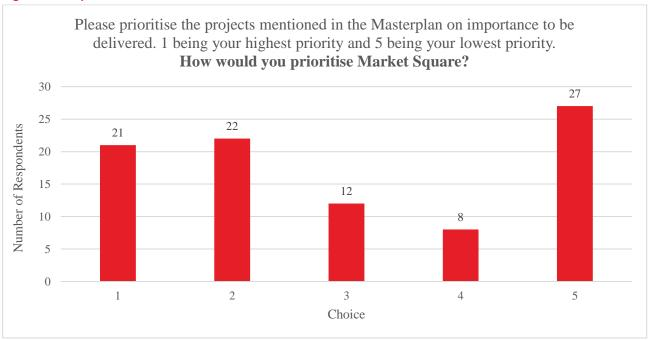


Question 10e: How would you prioritise Market Square?

90 respondents answered Question 10e. 48% of the respondents rated Market Square as being their highest priority, 13% rated it as mid-priority and 39% rated it as low priority*, as shown in Figure 31.

*1-2 being highest priority, 3 being mid-priority and 4-5 being lowest priority.

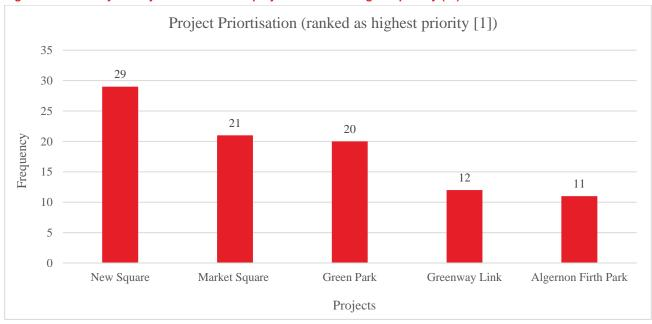
Figure 31: Responses to Question 10e



Project Prioritisation – Summary

A total of 446 responses were collected for Questions 10a-10e on project prioritisation. Most respondents ranked New Square and Green Park were as '1' (highest priority). Conversely, Greenway Link and Algernon Firth Park were ranked as '5' (lowest priority) by most respondents. The prioritisation of Market Square varied among respondents, with the majority ranking it as their highest priority ('1') and others placing it as their lowest priority ('5'). The results are displayed in Figure 32 and Figure 33.

Figure 32: Summary of Project Prioritisation - projects ranked as highest priority ('1')



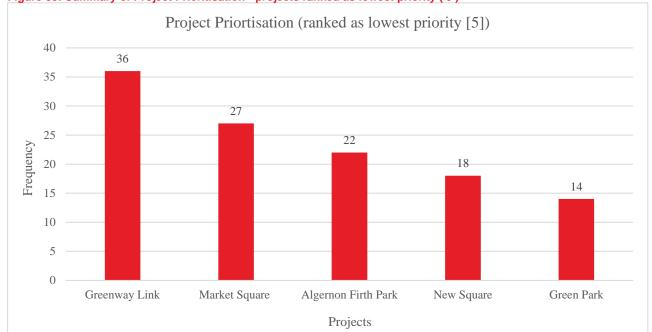


Figure 33: Summary of Project Prioritisation - projects ranked as lowest priority ('5')

Question 11: Do you have any further comment on the vision, objectives and potential projects?

Question 11 received responses from 78 participants, who provided further comments on the vision, objectives, and potential projects within the Heckmondwike Blueprint. The responses have been analysed and grouped into key themes. The three most prominent themes were grouped as follows:

- Provide new facilities and amenities, primarily targeting the young population;
- Improve traffic flow and road use; and
- Improve public transport and pedestrian / cyclist movements.

The other key themes and discussions are detailed in Figure 34 and Table 5.

Figure 34: Key Themes from Question 11

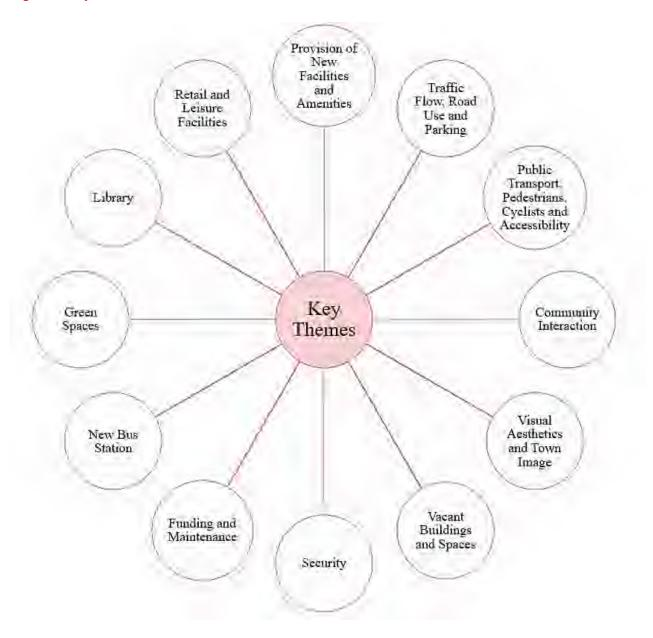


Table 5: Key themes and the corresponding details and frequency from Question 11

Key Themes	Detail (and frequency)	
General	 General support for the Blueprint and proposed projects (6) General support for the Greenway Link (3) 	
Support	 General support for the cycle lane (2) 	
Provision of new facilities and amenities	 Provision of a new skate park (11) Incorporate more recreational spaces to cater the community's needs, primarily young people – including new outdoor gyms and a basketball court (6) Provide more facilities, including public toilets, benches, litter bins, etc. (3) 	

	Install a water fountain in Green Park (1)
	Address congestion across the road network and improve traffic flow (6)
	Complete Spen Ringway as a cycle and walking route (4)
	Improve traffic management and address enforcement measures for parking to ensure safe traffic conditions (3)
	Improve accessibility and transportation options to healthcare services, including routes to Brookroyd Surgery (1)
	Allow vehicles to turn onto Market Street while maintaining a continued flow of traffic up High Street (1)
	Uncertainty about how the rerouted traffic will flow when Northgate is closed (1)
Traffic Flow, Road Use and	• Uncertainty about how the potential changes to Union Street and Greenside may affect traffic access to the town centre (1)
Accessibility	Allow traffic to flow smoothly during any construction or improvement works (1)
	Uncertainty about the necessity of having three lanes of traffic on Greenside (1)
	Concern about congestion and restricted traffic flow at Jeremy Lane (1)
	Reduction of traffic at Market Place to foster a more pleasant environment (1)
	• Ensure road safety, particularly regarding the pedestrian crossings and the timing of traffic lights outside Betfred (1)
	Discourage large lorries from travelling through the town centre (1)
	Widen Westgate / High Street and include a bypass to the town centre (1)
	Reroute road traffic to bypass Heckmondwike Town Centre (1)
	Incorporate more car parking and address parking enforcement (7)
	Improve pedestrian crossing facilities (i.e., pelican crossing at the Grammar School) (6)
	Encourage pedestrian movement (i.e., provide walkways and wider pavements) (4)
	• Improve cycle infrastructure – cycle racks, parking, etc. (3)
Public	• Improve bus services (3)
Transport, Pedestrians,	Reduce car dependency and increase the use of public transport and active travel (1)
Cyclists and Parking	Do not remove the blue badge parking in Market Place (1)
g	'Missing link' of Spen Ringway has no legal access and is difficult to pass (1)
	The gateway on Greenside should be moved to other side of Cook Lane as this is a safer route to Spen Ringway (1)
	Spen Ringway should be completed through the Heckmondwike Deep Cutting (1)
	Pedestrianise the road between High Street and Oldfield Lane (1)
	• Increase capacity of the proposed bus station – provide more than 4 spaces (3)
New Bus	General support of the new bus station with a push to prioritise this project (1)
Station	Uncertainty about the necessity and rational behind the proposed bus station (1)
	• General objection to the bus station – preference for the existing bus hub was expressed (1)

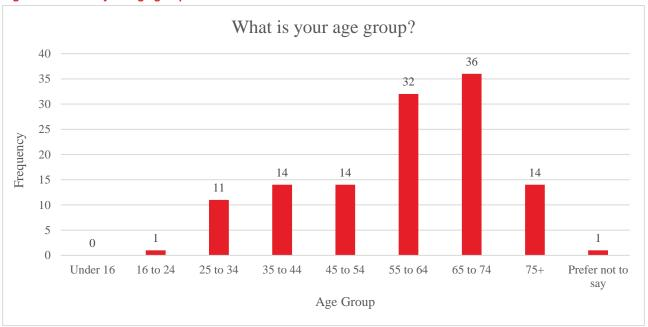
	Include facilities in the bus station, including toilets (1)
	Move bus station to the location of where the bus depot is (1)
	• Concerns about the proposed extension of Green Park, primarily how it would affect parking arrangements (3)
	Ensure that the green spaces are well-kept and maintained (3)
	General support for the extension of Firth Park (2)
	• Further extend Green Park (1)
	• Enhance Firth Park by providing more facilities, including picnic areas, toilets, etc. (1)
Green Spaces	Preserve mature trees on Oldfield Lane (1)
	Replace the existing parking between Oldfield Lane and High Street with green space (1)
	Protect and maintain natural elements within the town (1)
	Incorporate more flower bedding and greenery (1)
	Concerns about the park design (1)
	Protective screening around kids play area in Firth Park (1)
	Ensure the 'New Library' is followed through with (1)
Library	Respondents were expecting the new library to be mentioned (1)
	It was anticipated that the library would move years ago (1)
	Address social issues, primarily safety concerns, homelessness and harassment of shoppers (3)
Security and	• Enhancing cleanliness is a priority (2)
Cleanliness	• Consider the safety of certain areas, including the Greenway, and the lack of regular policing or rangers (2)
	Investment in shops and enterprises and create opportunities for local commerce (2)
Funding and	Refurbish shop fronts, emphasising they appear run-down and in need for improvement (4)
Maintenance	Investment in the people and buildings of Heckmondwike (1)
	Allocate more resources towards recreational activities within the park (1)
	Bring back yearly music festivals in Green Park (i.e., Crown of Lights music festival) (5)
	Diversify retail offerings in Heckmondwike (4)
	Provide more independent shops and markets (3)
Retail and Leisure	Integrate important community infrastructure into the regeneration plans (1)
	Engage the community through free town events and other activities (1)
	Provide affordable farmer's market (1)
	Desire for popular chain establishments (1)
Vacant	Utilise available land next to Firth Park and the unused car park space on Beck Lane (4)
Buildings and Spaces	• Repurpose and utilise vacant land and buildings for community and economic revitalisation (2)
Visual Aesthetics	Address the appearance of the town, primarily the vacant and unkempt buildings, specifically the old Halifax Bank (1)

and Town Image	Maintain consistent aesthetics of existing and future developments (1)
Community Interaction	Prioritise community bounding and interaction in Heckmondwike (1)
	• Request for more information on the relocation of public car parking, practicalities for market stalls on the modified Market Square, the closing of Northgate and traffic flow changes (3)
	• Address air pollution concerns in Heckmondwike (2)
Concerns and	• Consultation process is not inclusive – needs to be simplified (2)
Other Suggestions	• Error in the map presented in the Spatial Analysis – incorrectly shows the Ringway extending beyond Old Station Court (1)
	 Active involvement from the three councillors, considering its scale and potential for improvement within their wards (1)
	• Flood and drainage measures should be considered, particularly on Union Street (1)

3.2.1 What is your age group?

123 respondents answered the question regarding their age group, with most respondents falling within the '55 to 64' or '65 to 74' age range, as shown in Figure Figure 35.

Figure 35: What is your age group?



4. Discussion of consultation responses and next steps

4.1 Discussion

It is evident that a significant number of respondents frequently visit Heckmondwike town centre, with the majority visiting more than once a week either as residents or to visit family and friends. A few respondents also reported supporting a community group or having business ties in the town centre [Q1-2].

The majority of respondents accessed Heckmondwike town centre via car on their last visit. However, approximately one-third of the total respondents chose to walk to the town centre, reflecting a positive inclination towards active travel. Those travelling by bus, taxis and bicycles was limited to a few

respondents, however there was support for the proposed walking and cycling improvements as part of this blueprint, as well as support for the proposed improvements to the bus station. This highlights the potential of the proposed projects in promoting and facilitating more sustainable modes of transportation through enhancing the town's infrastructure for pedestrians and cyclists.

The feedback indicates that a significant majority of the respondents agree with the following three principles in support of the vision for Heckmondwike:

- Principle 1: Celebrate Community and Inclusivity;
- Principle 2: A Vibrant and Active Town with Strong Connectivity for All Users; and
- Principle 3: A Sustainable and Healthy Town with Good Access to Parks and Green Spaces.

Most respondents expressed their agreement that the Principles would support in realising the vision for Heckmondwike. This highlights their recognition of the importance of establishing a lively and well-connected town, with a strong sense of place and community, complimented by accessible green spaces [Q4a-4c].

The proposals to repurpose underutilised buildings and create a new public square in New Square were supported by most respondents (81%). The respondents generally agreed that these proposals align with Principle 2 of creating a vibrant and active town with strong connectivity (75%). It was also agreed that the proposals can contribute to Principle 3, which focuses on building a sustainable and healthy town with good access to parks and green spaces (75%). This suggests that the respondents appreciate the potential benefits of revitalising underutilised spaces and establishing a new public square [Q5a-5d].

The proposals for Green Park, which include creating a high-quality, safe public realm by closing off Northgate to traffic and providing safe pedestrian and cycle routes, received agreement from the majority of respondents (69%). The respondents agreed that these proposals align with Principles 1 (62%), 2 (71%) and 3 (78%) [Q6a-6d].

The proposals to create a high-quality public realm at Market Square received significant agreement from most respondents (80%), with agreement that the proposals align with Principles 1 (62%), 2 (68%) and 3 (76%) [Q7a-7d].

Similarly, for Algernon Firth Park, most respondents agreed that the proposals would improve access to and from the town centre (84%), and they believed these proposals could contribute to achieving all three principles [Q8a-8d].

Regarding the Greenway Link, the majority of respondents supported the proposals for improving access to the greenway from the town centre (83%). They also agreed that the proposals support Principle 1, with approximately 55% agreeing and 35% neutral that the proposals support this principle. The majority also agreed that the proposals support Principles 2 (67%) and 3 (72%) [Q9a-9d].

In summary, most respondents expressed agreement with the masterplan projects and their objectives and agreed that the Principles would support in realising the vision for Heckmondwike.

When ranking the masterplan projects, the results indicate that, while most respondents agreed with the proposals for each project, there was an emphasis on prioritising the creation of a high-quality public realm at New Square, Market Square and Green Park. This includes the provision of elements such as new footways, landscaping, and the closure of Northgate to improve the overall environment and elevate the town's experience [Q10a-10e].

A number of respondents highlighted the importance of providing new facilities and amenities, particularly for the younger population [Q11]. This indicates a recognition of the importance of access to parks and recreational and community facilities which cater to the diverse interests and needs of the community.

Regarding transportation, respondents expressed a desire for improved traffic management and parking solutions, as well as active travel improvements and improved bus services. Respondents also highlighted a need for the proposed initiatives to consider congestion issues and traffic flow. Some respondents expressed an interest in Spen Greenway as a walking, cycling and running route that could benefit from improvements

[Q11]. The blueprint shares this ambition for the Spen Greenway, with plans to enhance this route and improve connectivity to Heckmondwike.

Many respondents placed an emphasis on ensuring that green spaces are well-kept and maintained, without solely relying on volunteers. This indicates a recognition of the importance of sustained financial support and dedicated resources to ensure that town's green spaces are well-preserved and kept in optimal condition. There was general support for the extension of green spaces and the inclusion of public amenities to foster safety, a strong sense of place, and a pleasing overall aesthetic [Q11].

Another prominent theme was focused on utilising available land, such as the space next to Firth Park and the unused car park on Beck Lane, to revitalise the economy and community. This highlights the community's interest in repurposing vacant land and buildings for the benefit of the town. By repurposing these vacant spaces, the community envisions the potential for new economic activities, such as establishing businesses or community facilities that can contribute to local employment and economic growth. Additionally, repurposing these areas can create gathering spaces and amenities that cater to residents and visitors [Q11].

Overall, the feedback from respondents emphasised the importance of providing access to recreational opportunities, addressing transportation challenges, ensuring the maintenance of green spaces, and effectively utilising available land.

4.2 Next steps

From the feedback received the following next steps are proposed:

- 1. The projects as presented in the consultation are retained and taken forward as part of the blueprint finalisation as many respondents expressed support for the blueprint and proposed projects. In particular, the creation of a high-quality public realm at New Square, Market Square and Green Park were perceived as a high priority by many respondents.
- 2. The following changes are considered to the projects as presented:
 - A notional allowance is made for "street scene" improvements, e.g., general maintenance, litter bins, seating, accessibility improvements, wayfinding signage, etc. with this forming an additional project (the exact scope of which will need to be defined through further work).
- 3. As projects are developed, some of the more detailed written feedback received is reviewed and considered, and there will be further opportunities to review and comment on the more developed proposals.
- 4. The feedback received under the "Provision of new facilities and amenities" theme emphasised the importance of providing new facilities and amenities to cater to the needs and interests of the younger population (e.g., play and recreational facilities such as a skate park and basketball court). Algernon Firth Park has recently been refurbished with a new playground, outdoor play/fitness area and picnic area, and the proposals in this blueprint will complement and enhance these recent improvements through the addition of new signage to inform people of the amenities, a new walking/running track in Algernon Firth Park, as well as improved access to the parks and new areas of public realm to cater for all ages. This feedback is to be reviewed by Kirklees Council to determine whether there are opportunities to introduce and further improve community and recreational facilities as part of ongoing investment programmes.
- 5. The feedback received under the "Traffic Flow, Road Use and Accessibility" and "Public Transport, Pedestrians, Cyclists and Parking" theme in Question 11 is to be reviewed by Kirklees Council's highway officers to determine whether there are opportunities to address any of the issues raised as part of ongoing investment programmes, for example the Transforming Cities Fund proposals. The feedback received also suggests there is a traffic regulations enforcement issue to address.

6.	to be realised and the public fe	nue funding arrangements to allow some of the masterplan ambitions eedback to be acted upon. For example, planning a programme of ace the cleanliness of the town and enhance public realm.
dees Co	ouncil	Heckmondwike Blueprint

5. Conclusion

The public consultation on the Heckmondwike Blueprint masterplan aimed to be inclusive and engaging, to encourage the local community and stakeholders to provide their feedback. A range of traditional and digital methods of engagement were offered to involve as many people as possible.

In total, 234 respondents submitted a response (although not all respondents answered every question) to the public consultation questions, including responses submitted via Virtual Engage, social media, paper copy responses and email responses.

The feedback from the public and stakeholders will be taken into consideration in the development of the Heckmondwike Blueprint masterplan and subsequent project and programme development. The final masterplan will be published in 2023.

Appendix A: Publicity

Figure 36: Heckmondwike Town Centre Consultation Letter to Business Owners

The state of the second		Hinkles Or On
S Kirklees		The analysis Europe
Coomer		m/ Canre
		Howers all HD LSE
	www.ohleess you ill	Areokin arav — etikarara
		(Maj Disk)
Dear Burnings Ownin		
State your views on four shalls the ho	are an Huskonanawaké tawa kente	
Euseil on what we've learned from sides	no through the Listening to Montagan	OARD TO A DESCRIPTION
nngagnment", we re now laking the next : for Her Missindyillie town centre for the ne ilevitenment and priorities investment in	slep and asking you to get involved in oil 10 = 15 years. This will also help tol	developmi a visioni
investing in our local fown centres		
This consultation wit hippitent some fanta	stic potential protests that will tould be	and parties
industry withing area is green root and both improved theraits and solutionally a use in	provement to Green Part, hetter per	esman & cycle finks
	ls will not now the 199 of May to the 1 ve and those will be drup-th someths.	d). 90 of time 207. Linkin. Nyahous (Capens
cultum terrers plants and gleonery being the pulpid consultation on these proposations one are online queriturinane will be the around Horbino muville consile Volumentation in dialections.	no planted (please finn details embloris de will our mout foe 19° in May to the t we am flore will be drup-17 symbols in to a chompliothres if you have eny	d). 90 of time 207. Linkin. Nyahous (Capens
Cultum terrers plants and gleonery being the pulpid consultation on these proposations are similar one and online queri consultations will be the attraction that the material cultures and defermines and defermines and defermines and defermines are supplied to the supplied of the suppli	na planted (nież e jihn detajić englosio ile wiji mar man toe 19° in May to the 1 ve ami thore will be drup-17 sociologi in to a diagnij officer (f you have any) il tecknoondwike Esmor (f Marko) i Troe Pavillon	d). 90 of time 207. Linkin. Nyahous (Capens
cultum terrers plants and gleonery being the pulpid consultation on these proposations are significant to the serior on the serior of the serior on the blant multiple consists Vol. and almost and dates. Saturday of May = 98 min. 170 m s.	na planted (nież e jiho detajić englos z de wiji nar man toż 19° a May to the d we zm. Niore wiji ne drup-ti socioloż in to a zwanuj officer (f you hay) żoy i i Heckimundwikę Esmor (Marko) i Trie Paviligo Brigitino Suceo Grammicky Comjo	d). 90 of time 207. Linkin. Nyahous (Capens
Collection terms of plants and gleonery being the pulpor consultation on these progressions one are confined questional experiences will be the area on the bloom advilles where your sumstances and clater in the plants of the sums of t	no planted (please film details engloric le will car mout me 19° in May to the di ve and flore will be droped socional in to a crossill officer if you have any i if the Payling Brighton Society Committely Conju- The Payling the Lic across the complishors photos gny-lik forchmondwake-blicement, or	d), 90 of time 787. I HKIT. Il yaphous It Capo he guer Hous af Nrs foll oylro
Collection terms of plants and gleonery being the pulpide of assistant in an fivese programs into one an existing questionnaire will us the arm an Horland navine where you send a times and otate. Calorday 20 May = 93 mid. 1 Juni site. Franchist 25 May = 12 parts 2 parts. Trunchist 25 May = 12 parts 2 parts. Trunchist 25 May = 12 parts 2 parts. We not a want to us eight www. And there is any navine to we have a continuous and the colors.	no planted (please film details engloric le will non rount he 19% in May to the a we are filmer will be droped someons in to a crossol officer (flyou have any) if the Pavillan 3hghion (someon community) conju- The Pavillan the Pavillan the Pavillan gov-lik heckmandwike-bluen ant, o you EREEFO () envelope	d). 90 out have 76%. Indep. N vandous Compone passinous af Mistoul ovino 1 vand No
The pullibror assistant and greenery bearing me and order proposations are an additional and these proposations are an anti-dependent of the end of the en	no planted (please film details engloric le will non rount he 19% in May to the a we are filmer will be droped someons in to a crossol officer (flyou have any) if the Pavillan 3hghion (someon community) conju- The Pavillan the Pavillan the Pavillan gov-lik heckmandwike-bluen ant, o you EREEFO () envelope	d). 90 out have 76 €. India. Novahous (I ⊆apa ne pusa nous af Mastollovino I vuna No
The pullibror assistant and greenery bearing me an ordinary questionners will use the arrorant Heritago mounts arrorant arrorant may be a from size of the arrorant mounts of the arrorant mounts arrorant arrorant mounts arrorant arrorant mounts arrorant arrorant mounts are arrorant mounts.	no planted (please film details engloric le will non rount he 19% in May to the a we are filmer will be droped someons in to a crossol officer (flyou have any) if the Pavillan 3hghion (someon community) conju- The Pavillan the Pavillan the Pavillan gov-lik heckmandwike-bluen ant, o you EREEFO () envelope	d). 90 out have 76 €. India. Novahous (I ⊆apa ne pusa nous af Mastollovino I vuna No
The pullible or assistant and greenery bearing manufacture and anomalism or assistant and these proposes into one and one and one and one and other was and other and	na planted (please film details enclosis le will non roun me 19% at May to the d we are those will be dispert socions in to a cronnil officer (f you have any) if (ecknondwike Earnord Marko) if the Paylition 30 ethics (community socion The Paylition) ch - rounding ch - rounding ch - rounding while REEPO () envelope (yet) - and please (immonitor that your	d). 90 out have 76 €. India. Novahous (I ⊆apa ne pusa nous af Mastollovino I vuna No
The pulpido consultation from these programs in a command will up the around Horizon making of the end of the	na planted (please film details enclosis le will non roun me 19% at May to the d we are those will be dispert socions in to a cronnil officer (f you have any) if (ecknondwike Earnord Marko) if the Paylition 30 ethics (community socion The Paylition) ch - rounding ch - rounding ch - rounding while REEPO () envelope (yet) - and please (immonitor that your	d). 90 out have 76 €. India. Novahous (I ⊆apa ne pusa nous af Mastollovino I vuna No



Kirklees Council
Heckmondwike Blueprint
Civic Centre 3
Huddersfield HD1 2EY
www.kirkleees.gov.uk/heckmondwike-blueprint
May 2023

Dear Resident

Share your views to help shape the future of Heckmondwike town centre

Based on what we've learned from citizens through the 'Listening to Heckmondwike Place Standard engagement', we're now taking the next step and asking you to get involved in developing a vision for Heckmondwike town centre for the next 10 – 15 years. This will also help inform project development and prioritise investment in the town.

Investing in our local town centres

This consultation will highlight some fantastic potential projects that will build on and enhance Heckmondwike. Alongside existing projects the Town Centre Blueprint is delivering such as the new bus station which will upgrade the current 4-stand bus hub into a bus station with improved public realm, an indoor waiting area, a green roof and toilets. Aspirations of the Blueprint also include a new and improved library and community space, improvements to Green Park, better pedestrian & cycle links through the town centre, a bigger, more family-friendly Market Square and an improved public realm – all with more trees, plants and greenery being planted.

The public consultation on these proposals will run from the 19th of May 2023 to the 19th of June 2023. During this time, an online questionnaire will be live and there will be drop-in sessions at various locations around Heckmondwike where you can talk to a council officer, if you have any questions, at the following times and dates: -

- Sat 20th May 9am to 12pm at Heckmondwike Farmer's Market
- Thurs 25th May 12pm to 2pm at The Pavilion
- Thurs 8 June 2pm to 4pm at Brighton Street Community Centre
- Tues 13 June 6pm to 8pm at The Pavilion

We look forward to receiving your feedback – to access the consultation, please scan the QR code below to visit our website: www.kirklees.gov.uk/heckmondwike-blueprint. To request a free, hard copy of the questionnaire, information pack and return freepost envelope to be posted out, please email ourlocalcentres@kirklees.gov.uk or ring 01484 221000 and ask for a Heckmondwike Blueprint pack.

Thank you for taking the time to get involved – and please remember that your ward councillors are around to support you.

Yours faithfully,



David Shepherd

Strategic Director, Growth and Regeneration, Kirklees Council

Heckmondwike Councillors:

Cllr Aafaq Butt Aafaq.Butt@kirklees.gov.uk
Cllr Steve Hall Steve.Hall@kirklees.gov.uk



Appendix B: Consultation Materials

Figure 38: Screenshot of Virtual Engage



Figure 39: Consultation Boards





Our local Centres

Heckmondwike Town Centre

Kirklees Council's Cabinet has endorsed a plan-led approach to investment in local centres across the district. Initially, this programme Will see £1.5 million invested into each of four town centres across the district. Cleckheaton, Batley, Heckmondwike and Halmfirth. This fund will support the delivery of projects aligned with the focus areas shown below.

Consultants Arup and Huse are working on behalf of Kirklees Council. to produce a blueprint for Heckmondwike which seeks to build on The heritage of the town whilst looking to the future. This blueprint Will guide investment in the town over a ten-to-fifteen-year period. It builds on the feedback received as part of the Kirklees Place Standard process.

We would like to hear your views on the emerging blueprint proposals. This will shape the final blueprint and help Kirklees Council decide which projects to deliver first, using the available funding



Support for retail, employment, community, and local centre activity



Improved community safety.



Sustainable travel

and climate change

measures.

Culture, ert, and leisure

ectivities

Public realm/ landscaping, heritage, conservation, and better design





Below: Images showing Hacilmondwire now



View from the bus station



View of the memorial



View from Northgate

Heelmandwice Streamint Proposals







Heckmondwike Baselining

As part of creating a basaline for Hackmondwike, the project team have:

- · Reviewed local and wider planning policy
- · Reviewed previous public consultation leedback from the Place Standards Toolkil
- · Analysed socio economic data for Heclimondwike and Wider Kirksees
- Engaged with elected members within the word
- * Worked with afficers from Kirklees Council
- * Carned out site Visits to Heckmondwike
- + Carned out spatial and architectural analysis of Heckmandwike town centre
- . Carned out a car parking survey of all public car parks within and adjacent to the town centre.

Ward mainters



Councillor Asfeq Butt



Councilion Steve Hall



Councillon Viv Kendrick

We have appraised the strengths, Weaknesses, opportunities and threats for Heckmondwike. These are summarised below and have guided development of the emerging masterplan



Spen Valley and National Cycle Network (NCN) 44 in dose proximity



Community groups and sense of community



Green Park and Algemon Firth Park



Well connected public THEIRSDOR



Lack of quality pedestrian and cycling routes



Lack of identity



Poor access within the town



Poor air quality

Weaknesses

Opportunities

Strangths



Stronger connectivity for pedestrians and cyclists



Opportunities to improve linkages into the NCN 66 and Spen Greeway



More community tacilities and events



Bus Station upgrades



Safety and crime levels in area



Nearby larger towns and cities

Threats



Dominance of busy roads



Perception of rown

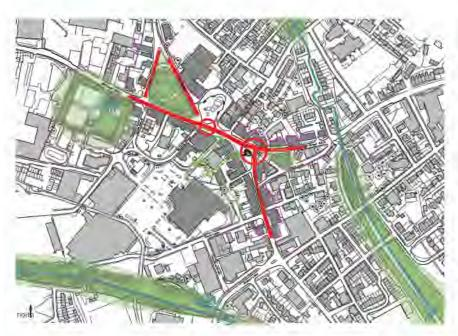
Her monto de Bluentini Empresays 1.3







Heckmondwike Spatial Analysis





Green Space

Heckmonnwike is well catered for in terms of greenspace. The fown is connected to both the Spen Greenway which provides a six-milestong linear park for pedestrians and cyclists to the south and the Spen Valley Ringway to the sast. Within the lown are Green Park and Algemon Firth Park providing space for evercise and relaxing. These are great assets for the town but all suffer from poor visual and physical connectivity. Market Square has been given over to parking in an already car dominated townscape, making the town centre feet unwelcoming

Key codes.

Good quality greenspace

Other greenspace

Playspace poor quality

Pedestrian routes

Pedestrian barrier Dangerous junction with goor

pedestrian crossing

Pedestrian and sycle routes

- Study Area

Highways

The town is impacted by the Ao38 moving traffic west to east, this in turn impacts on Northgale and Greenside to the north and Market Street to the south. The high stree! is a major route for traffic and this dominates the stree! scene leaving little positive space for pedestrians Crossing the A698 is constrained to a couple of barriered locations that inhibit movement across the street. Green Park, a strong asset for the lown, exists as an Island surrounded by multi-lane traffic The bus station is altuated in the centre of the town and is wellused. The space is unwelcoming however there are plans to upgrade this facility. There are small car paris around the town, along with the supermarket car park to the south that has strong pedestrian links with the Westgate & High Street.

Key codes-

M Bus Station

Bus Stop

Venicle flow - two way

Vehicle flaw - one way

Public car parl Supermarket access

W Venicular and pedestrien conflict

Health and Amer Elizabeth Proposals







Heckmondwike Town Centre Blueprint

Hecl mondwike has many strengths including a vibrent town centre with a strong heritage, Green Park. Algernon First Pari and being in close proximity to the Spen Valley and the Netional Cycle Network Route 66. This blueprint sima to build on these strengths.

We have developed three nigh-level principles for the fown centre, using a plane-based approach focusing or physical interventions to create change in the lown centre

The vision and supporting principles for the town centre blueprint are set out below. These have been developed following the spatial analysis and SWOT analysis, and have been used to guine identification of the projects in the town centre

The Vision

Heckmondwike:

4 Realthy, worant town centre where paople are group to live and work and relax

Supporting Principles



Principle 1: Celebrating community and inclusivity

The lown has a strong sense of place by providing and celebrating cultural assets. through community events, man els and community facilities which are engaging for all ages



Principle 2: A vibrant and active town with strong connectivity for all users Improved connectivity and led bility

throughout the town supporting sale and attractive pedestrian and cycling roules



Principle 3: A sustainable and healthy town with good access to parks and green space

Enhanced natural assets and the creation of new green spaces and pocket parks to support the wellbeing and health of residents and sustainability of the sown

Keys:

- Public Ranton New Daveloamen)
- · Sateway Pedestrianiustion
- Maw Farking New Demminity agecs /
- Road Amendments
- · New Cressing
- → Improved Signage

 New Playground + Walk/Run track
- *** Cycle lane - Cycle Parking











Heckmondwike Projects

This page provides a high-level description of the proposed projects in Heckmonawike town centre. These may be delivered by Wirkless Counc., developers or other stakeholders. Further detail on the individual. projects is provided on the following pages.

This blueprint will be developed following public consultation in response to the feedback received. Kirklees Council will then be able to assign the identified E) 5m of funding and apply for funding for future projects when it becomes available

The phasing of projects will depend on resiback received, project prioritisation and the syailability of funding.

Algermin Firth Fark

- Etiension of the pan
- New crossing connecting Algernon Park with Great Park
- . New signage and a stronger name of place
- + New walking / running track with bester lighting.

Bus Stallin

- Better and safer connectivity for pedeal/riens and cycliate
- . Hew landscaping and comfortable seating areas
- . Reduced vehicle dominance
- Tollets

Greenway Line

- Widened and improved access to the Greenway
- + New signage
- · Irew Lighting
- · A new cycle lane is creete a safe connection into Market

- Feduced verviole dominance
- . New public square with seeting and planting
- More space for flaviote uses
- Uniderused buildings refurb shec

Markin, Squar

- + Recopals parking
- * Breen soft edge to the opace to presse a batter environment for pedecitions and shoopers
- · High quality public realm with seating and safe pro seved footways
- . Space for market stalts

Green Park

- + Re-routing traffic to extend me park and radius variote dominance and noise.
- + New high-quality poblic
- · New landscaping planting. end seating areas providing comfortable areas to all and enjoy.



Herbmanow as Elverning Proposals







Heckmondwike Projects

Projects

The following pages provide some further detail on the proposed projects and how these will deliver on the blueprint aims of reducing the dominance of traffic, improving the environment, and giving more space for people to enjoy the fown sculture. It sure, her laye and community offer.

Heckmonnwike is currently dominated by traffic The A638 hatween the motor yey and Dewsbury runs Unrough the centre and the locals are consigned to narrow payements and complex crossing points. The main square has become a carpark and it doesn't feet like a place to spend time

It is not feasible to move the rose and its traine so the concept is to move the people. By creating a new pedestrian axis away from the A638 and rerouging cars. away from the north side of the memorial park the lown begins to have quality public ream on which to build a new Liture Linking these spaces with the Greenway adds further to a new direction for the lown





New Square from above, with the Market Square in the background



View towards the New Square



Bus Station looking rowards Green Park



Green Park extended up to the buildings



Green Part / Bus Station Crossing

New Square

Shiffing the sais prested the apportunity to restice a new public square away from the noise and irritation of the traffic. This could include a new library and community building, new public realm with saiding designed to encourage interaction. The bings hall could be refurbished and reprientated to provide positive use overlooking the main space. A mural or artwork could be displayed on the rear walls of the existing Westgete retail units. The square would be designed to or informal and intimate whilst still providing enough space for flexible uses

Bus Station

The proposed new bus station sits in the heart of the lown. The proposal to close Northquite to traffic. dramatically lessens vehicle flows in this area and makes the space more connected and safe. New landscaping will help soften the frontage and create a comfortable space to sit and Wall

Green Park

Green Park and its memorial, winits a loved space is completely separated from the town by busy roads. on all 1 sides. By rerouting the treffic off Northgate, the park can be extended up to the south facing shops creating high quality, safe public realm that people spend time in. The formal elements of the space Will be protected Whilst the park can now have a soft welcoming edge that can be accessed without crossing netween cars. This additional space also provides an apportunity to introduce a cycle lane alongside new footweys, unlying Green Park to the New Square and Greenway and enhancing connectivity for all users







Heckmondwike Projects





Market Square for local communities to enjoy

Market Square

The Market Square should be the heart, Currently, apart from the listed clock, the space is just a hard surfaced car park with nowhere to sit and no landscaping. The space is completely open and dominated by Northgate and Market Street. We aim to relocate the parking onto Oldfield Lane (with potential to keep some accessible bays) and create a green, defensible edge to the space that creates a better environment for shoppers whilst making the town centre look cared for and attractive. Within the green edge we will create high quality public realm with seating and footways that are protected and safe. The space will be flexible and provide space for market stalls, bringing more vibrancy and buzz to the town centre.



New Park Entrance at Algernon Firth Park

Algernon Firth Park

Heckmondwike has so many positive elements. Algernon Firth Park has recently been refurbished with a new playground, fitness and picnic area. A new gateway has been constructed over the existing entrance, and we propose to add new signage on Westgate to help reinforce the connection with the town and green park.

The current pedestrian access from the town is along Westgete. We propose to add new crossings directly from Green Park, making the link as strong as possible with the constraints of the road network. New signage within Green Park will inform people of the amenities. The park also feels like a dead end so we are proposing a well-lit walkway / jogging track that reconnects the whole of the area. The site adjacent is allocated for housing and provides an opportunity to extend the park and its access into this space. This is critical to ensure the park feels safe and loved. The new housing should overlook the space to engender an element of community involvement and ownership.



Improved Greenway Link

Greenway Link

Another positive is the Spen Greenway that connects Heckmondwike to Cleckheaton, Dewsbury Moor and beyond. It is a well used walking, cycling and running trail that links poorly with the town. We aim to widen and improve the access point on Station Road and add new signage and lighting to improve the Greenways visibility. A new cycle lane along Swallow Street and Beck Lane will create a safe connection into the new Market Square and the centre of the town.



Main Vehicle movements

Main Pedestrian movements

Heckmondwike concept showing key movements

Heckmondwike concept

This drawing aims to reinforce the concept, it highlights how changing the pedestrian axis creates comfortable safe environments for people away from the traffic, With well considered crossings and good clear signage the link to Algernon Firth Park can be improved upon too.

Heckmondwike Blueprint Proposals







Feedback and next steps

Thank you for taking the time to read this buteannt Your views are really important to us in shaping the future of Heal mondwike town centre.

The Consultation Period is from the 19th May to the 19th June 2023.

Please submit your feedback by 5pm on the 19th June through are of the fallowing methods.



OR CODE

Virtual Consultation Room.



DurLocalCentres@kirklees.gov.uk



https://www.kirklees.gov.uk/beta/investmentand-regeneration/our-local-centres.asp.



Town Centre Regeneration PO Bar 1720

Huddersfield HO1 PEL

To understand more about the proposed blueprint and projects, feel free to come to one of our dragin sessions, Which Will be staffed by Kirklees Council

- Saturday 20 May -Bam to 12pm at Heckmondwike Farmer's Market
- . Thursday 8 June -Zpm ta 4pm at Brighton Street Community Centre
- . Thursday 25 May -12pm to 2pm at The Pevilion
- . Tuesday 13 June dom to Bom at The Pavilian

In eddition, you can access the boards and the consultation room virtually throughout the consultation period and provide your feedback via the GR code or wet link.

You can also request a paper copy of this pack by contacting the Council through any of the contact methods detailed on the left-hand side of this page.

Next steps

Rei ew feedback and

idemily changes

Once the consultation closes at 5pm on the 19th June 2023, all the feedback received will be reviewed and used to inform the final blueprint for Heckmandwike Town Centre

We will sat out the key themes and actions from this consultation feedback, and prepare a Community Engagement report. This will be published alongside the blueprint in 2023.



New Square from above, with Market Square in the background



Market Square from above, with New Square in the background

Draft blueprint and project development

Public sineulcation

Community Епрадетеля терот.

Cabinet approval of slueprint and projects

Perine Myeprint and

deve to process.

-seigh El 5m available funding to plueprint Projects

Develop invasament plan my Hes managers

Apply for furnish tunning where upportunities arise

Deliver Projects

Heckmondow to Etneprint Proposals